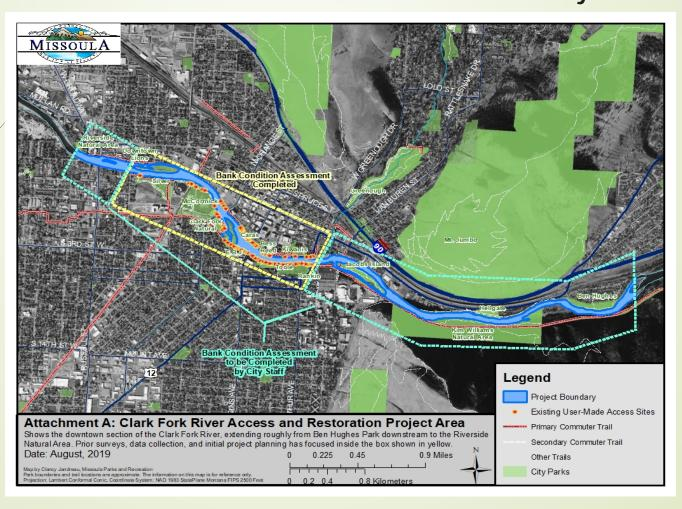
# Capital Improvements Initial Undertakings

2018 Open Space Bond

#### Clark Fork River Sustainable Access and Restoration Project

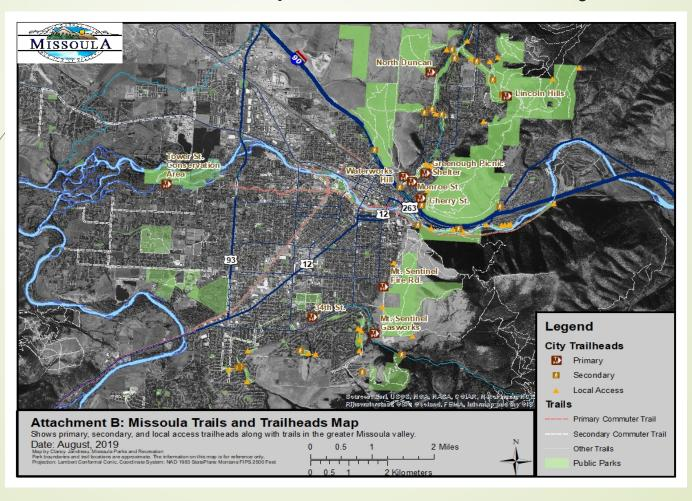


#### Clark Fork River Sustainable Access and Restoration Project

| CLARK FORK RIVER ACCESS & RESTORATION PHASE 1 INITIAL BUDGET   |               |  |  |  |  |
|--|---------------|--|--|--|--|
| Activities   | Average Costs | Funding Source                         |  |  |  |
| Survey of user-made access points within project area, partnership building, fundraising, public process | \$25,000.00   | Project Coordinator's In-kind<br>labor |  |  |  |
| Project Design and formal public process   | \$45,000.00   | 2018 Open Space Bond                   |  |  |  |
| Engineering and permitting   | \$180,000.00  | 2018 Open Space Bond                   |  |  |  |
| Estimated Initial Project Cost   | \$250,000     |  |  |  |  |

2018 Open Space Bond Request: up to \$225,000

# Missoula Conservation Lands Trailhead Improvement Projects



#### Missoula Conservation Lands Trailhead Improvement Projects

| Activity   | Average Costs | Funding Source                                |
|--|---------------|---|
| Upgrade of existing Primary and<br>Secondary Trailheads to meet City<br>standards and ordinances   | \$165,000.00  | Open Space Bond Grants<br>& Donations         |
| Supplies and Materials for upgrade of local access points  | \$12,000      | Conservation Mil Levy &<br>Msla Park District |
| Labor & equipment costs for coordination and install limited trailhead infrastructure at primary & secondary Trailheads and all local access points. | \$86,000      | Conservation Mil Levy &<br>Msla Park District |
| Estimated Total Project Cost   | \$263,000     |   |

2018 Open Space Bond Request: up to \$165,000

# Missoula Conservation Lands Trailhead Improvement Projects-



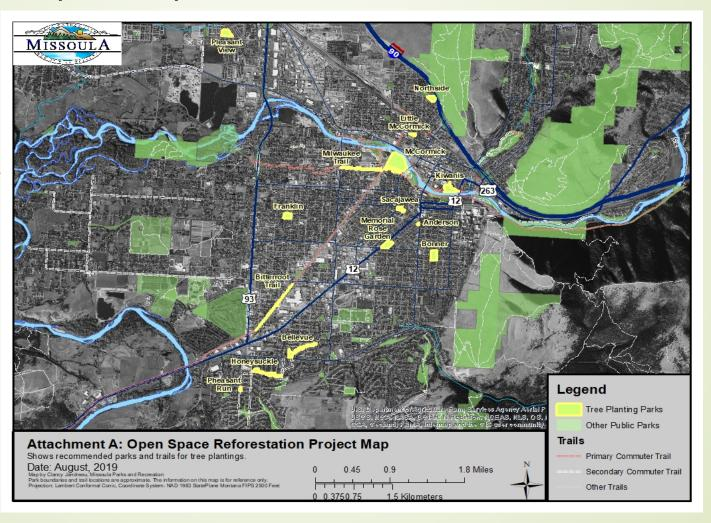


# Missoula Conservation Lands Trailhead Improvement Projects

| Waterworks Hill Trailhead and Accessible Trail  |               |   |  |  |
|---|---------------|---|--|--|
| Activity  | Average Costs | Funding Source  |  |  |
| Engineering/Surveying /permitting of trailhead & amenities, design of onsite interpretation, construction oversight | \$135,000.00  | Open Space Bond   |  |  |
| Access road improvements  | \$170,200.00  | Msla. Street Dist. Plus private donation                                  |  |  |
| Construction of Water Utility access and Parking lot  | \$130,500.00  | Msla. Water Utility Capital<br>Improvement Fund,<br>Conservation Mil Levy |  |  |
| Trailhead construction  | \$83,000      | Conservation Mil Levy, Msla.<br>Water Utility Capital<br>Improvement Fund |  |  |
| ADA loop trail & Overlook   | 86,500        | Conservation Mil Levy, Grants and Donations                               |  |  |
| Estimated Total Project Cost  | \$605,200     |   |  |  |

2018 Open Space Bond Request: up to \$135,000

#### Open Space Reforestation



# Open Space Reforestation Project

| Activity  | Estimated<br>Quantities | Estimated Costs | Funding Source                               |
|---|-------------------------|-----------------|--|
| Total Trees Planted   | 457-650                 | \$250,000.00    | Open Space Bond                              |
|   |                         |                 |  |
| Total Trees Removed   | 65                      | \$69,800.00     | Grants, Partnerships and<br>Park District    |
| Irrigation Installation                                       | 2                       | \$49,900.00     | Grants, Partnerships and<br>Park District    |
| Project Design, management, coordination and replanting hours | 2,500                   | \$40,000.00     | In-kind labor both staff and volunteer hours |
| Total Cost w/ Irrigation                                      |                         | \$409,700.00    |  |

2018 Open Space Bond Request: up to \$250,000