

Mark Todorovich Public Works & Mobility, Surface Transportation April 6, 2022





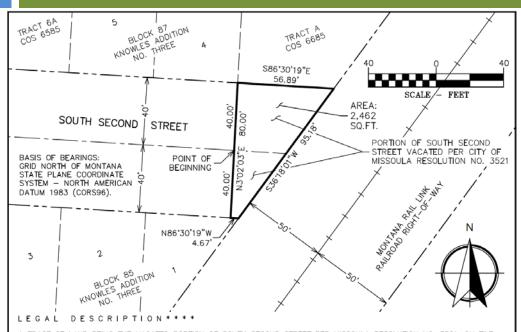
Vicinity Map





Requested PUE Vacation





A TRACT OF LAND BEING THE VACATED PORTION OF SOUTH SECOND STREET PER MISSOULA RESOLUTION NO. 3521, ON FILE AND OF PUBLIC RECORD IN MISSOULA COUNTY, MONTANA; LOCATED IN THE SOUTHWEST QUARTER OF SECTION 21, TOWNSHIP 13 NORTH, RANGE 19 WEST, PRINCIPAL MERIDIAN, MONTANA; MORE PARTICULARLY DESCRIBED AS FOLLOWS:

BEGINNING AT THE SOUTHWEST CORNER OF TRACT A OF CERTIFICATE OF SURVEY NO. 6685, ON FILE AND OF PUBLIC RECORD IN MISSOULA COUNTY, MONTANA; THENCE N 0.3702/03" E ALONG THE WESTERLY LINE OF SAID TRACT A, 40.00 FEET TO A POINT ON THE NORTHERLY RIGHT—OF—WAY LINE OF SOUTH SECOND STREET; THENCE S 86*30'19" E ALONG SAID NORTHERLY RIGHT—OF—WAY LINE, 56.89 FEET TO A POINT ON THE NORTHWESTERLY LINE OF MONTANA RAIL LINK RAILROAD RIGHT—OF—WAY; THENCE S 36*18'01" W ALONG SAID NORTHWESTERLY LINE, 95.18 FEET TO A POINT ON THE SOUTHERLY RIGHT—OF—WAY LINE OF SOUTH SECOND STREET; THENCE N 68*30'19" W ALONG SAID SOUTHERLY RIGHT—OF—WAY LINE, 4.67 FEET TO A POINT ON THE SOUTHERLY PROLONGATION OF THE WESTERLY LINE OF SAID TRACT A; THENCE N 0.3702'03" E ALONG SAID SOUTHERLY PROLONGATION, 40.00 FEET TO THE POINT OF BEGINNING; CONTAINING 2,462 SQUARE FEET, MORE OR LESS.

THIS EXHIBIT WAS PREPARED UNDER MY SUPERVISION.

O3/10/2021

KIRK F. ADKINS, P.L.S.

MONTANA LICENSE NO. 16734LS
FOR WGM GROUP, INC.

UNLESS SIGNED, SEALED, AND DATED, THIS IS A PRELIMINARY OR UNOFFICIAL DOCUMENT AND

CANNOT BE RELIED UPON IN WHOLE OR PART.

EXHIBIT "A"

LOCATED IN THE SW 1/4 OF SECTION 21, T. 13 N., R. 19 W., P.M., M. MISSOULA, MONTANA



PROJECT: 20-09-01
FLE Not: 200901_cose=voc.dwg
FLE PAIN
k-y-ab-000001_cose=voc.dwg
FLE PAIN
k-y-ab-000001_cos
FLE PAIN
k-y-ab-000001_cos
FLE PAIN
FLE



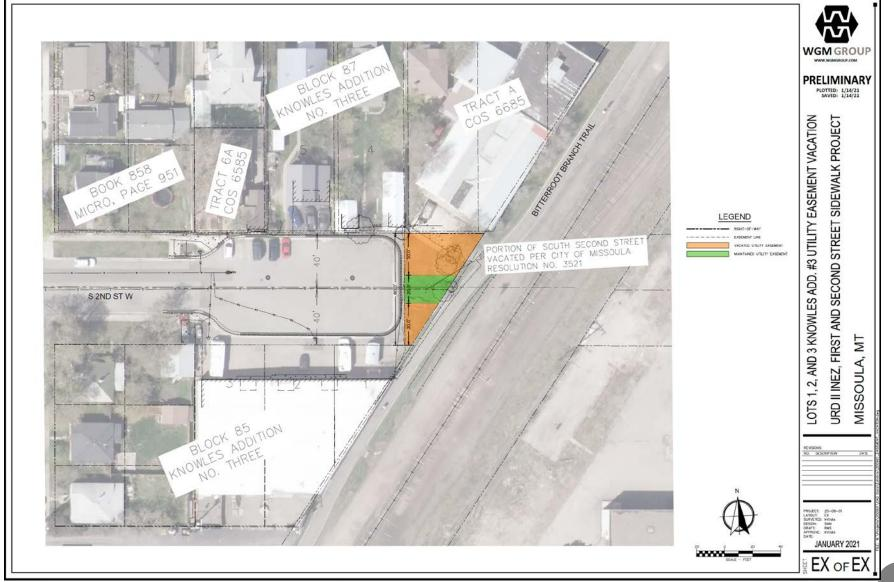
Area Photo





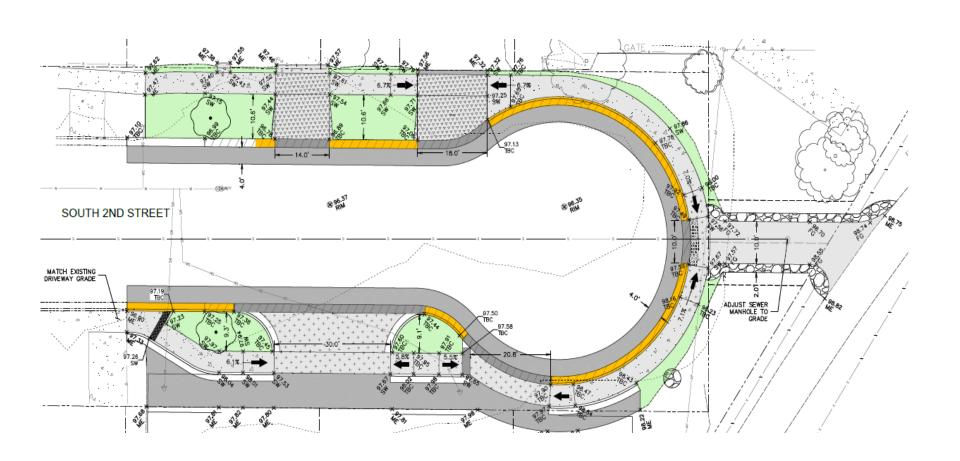
Aerial – Maintained PUE





RFC Plan







Recommendation



Adopt a resolution of intention to vacate the public utility easement.