

## Bluebird-North Hills

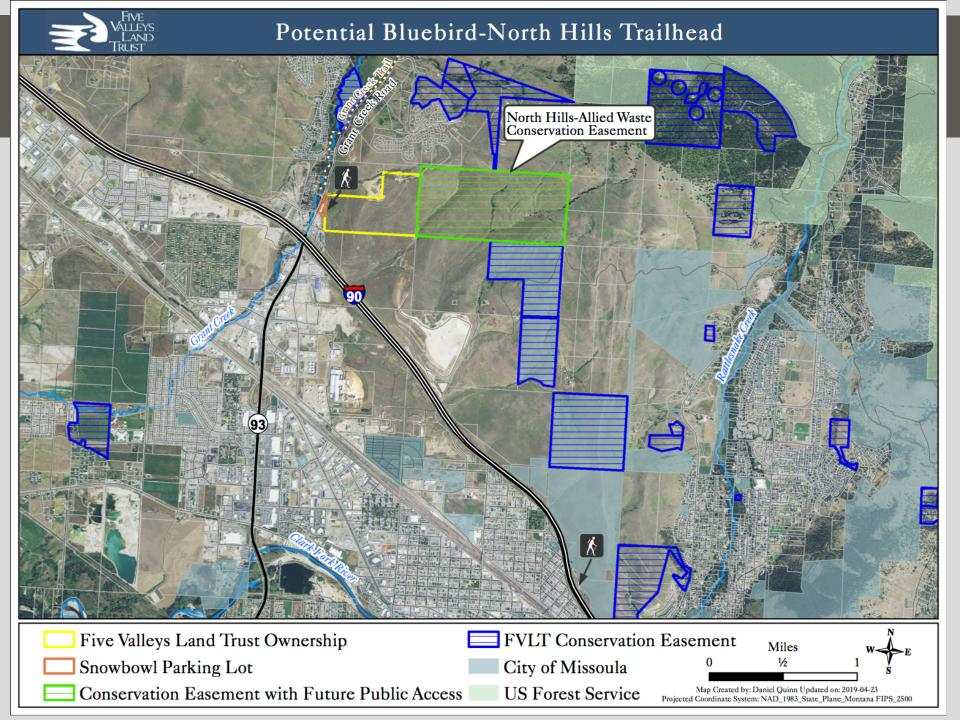
Proposed 2006 Open Space Acquisition

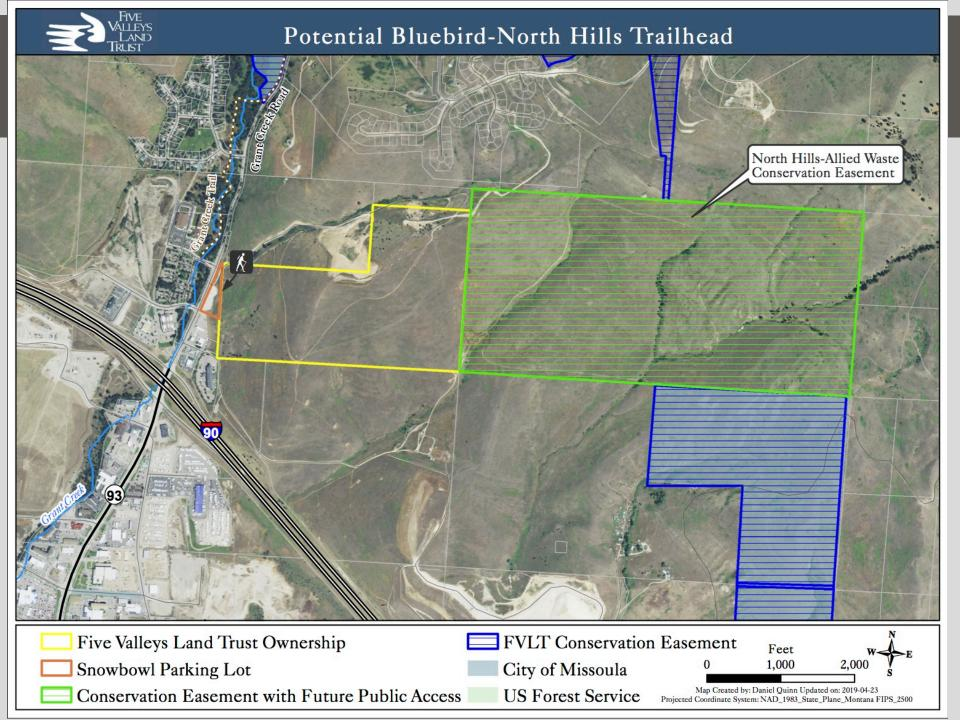


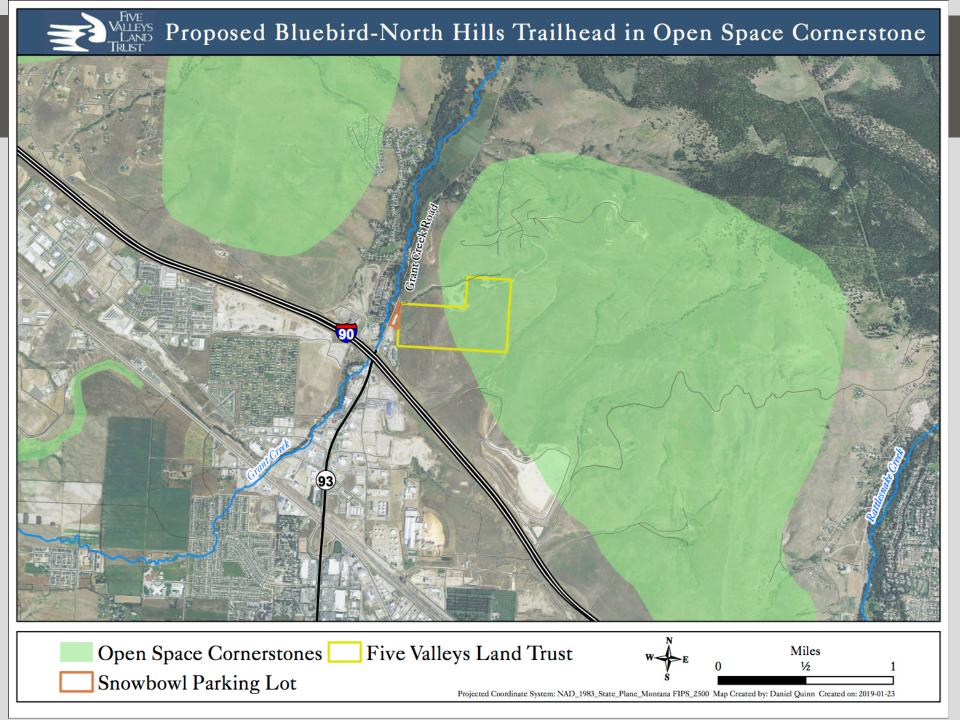


### Bluebird-North Hills











# Public Access





### Scenic Values



Photo by Brian Christianson



## Plant & Wildlife Habitat





### Management



Conservation Easement w/ Public Access

Map Created by: Daniel Quinn Created on: 2019-07-09 Projected Coordinate System: NAD\_1983\_State\_Plane\_Montana FIPS\_2500

#### **Existing Conditions**

- Portion of Wheeler Gravel Pit
- Communication Facility
- Slump
- Existing "road" network

#### **Full Site Assessment**

- Conservation and Recreation Plan, including public process
- Conservation/Stewardship Mill Levy



### **Bluebird-North Hills Acquisition Budget**

Open Space Bond request	\$450,000
Landowner contribution (in-kind)	\$210,000
Appraised Fair Market Value of Fee Property	\$660,000



# Support





### Requested Action

Approve a resolution of the Missoula City Council to expend up to \$450,000 of 2006 Open Space Bond proceeds to purchase 124 acres of open space land in Missoula's North Hills called the Bluebird-North Hills Project - to protect scenic open space and wildlife habitat, provide a new public access trailhead and recreational trail, and pay transaction and projectrelated costs associated with the acquisition.

Missoula Board of County **Commissioners** concur with the City Council and approve the expenditure of up to \$450,000 of the City's portion of the 2006 Open Space Bond funds to purchase 124 acres of open space land for the Bluebird - North Hills open space project, based on findings that the project qualifies for funding, that the City has referred a recommendation of approval, that the project meets the purposes of the open space bond, and that the project has not been determined unlawful. This is contingent on receipt of the signed City Approval Resolution."